

## **CITY OF GOLETA**

Ellwood Onshore Oil and Gas
Processing Facility
Amortization Study

Prepared by: William D. Cheek Donald L. Flessner Charles G. Kemp

March 4, 2016

Baker & O'Brien, Inc. 12001 N. Central Expressway, Suite 1200 Dallas, TX 75243

# **TABLE OF CONTENTS**

LEGAL NOTICE	1
EXECUTIVE SUMMARY	2
INTRODUCTION	4
ELLWOOD FACILITIES	6
HISTORICAL OVERVIEW	6
EXISTING FACILITIES	7
ELLWOOD ONSHORE FACILITY	7
LINE 96	
PLATFORM HOLLY	
PIER 421	
FUTURE DEVELOPMENT	
ELLWOOD LEASE LINE ADJUSTMENT PROJECT	
PIER 421 PROJECT	
EOF CLOSURE	
OPERATION OF PLATFORM HOLLY	
TREATMENT OF PRODUCED GAS AND LIQUIDS	15
AMORTIZATION METHODOLOGY	16
AMORTIZATION MODEL	17
CAPITAL INVESTMENT	18
ORIGINAL INVESTMENT	18
SUSTAINING CAPITAL INVESTMENT	19
DEPRECIATION	19
INCOME ANALYSIS	20
REVENUES	20
OPERATING COSTS	21
CHANGES TO THE ORIGINAL STUDY	21
SCENARIO ANALYSIS	22
DETERMINATION OF AMORTIZATION PERIOD	23
ORIGINAL INVESTMENT ANALYSIS	23
VENOCO INVESTMENT ANALYSIS	
SCENARIO ANALYSIS	
CONCLUSION	
LIST OF EXHIBITS	26

## **TABLE OF CONTENTS**

- EXHIBIT A LIST OF INFORMATION CONSIDERED
- EXHIBIT B LOCATIONS OF ELLWOOD FACILITIES
- EXHIBIT C ELLWOOD ONSHORE FACILITY
- EXHIBIT D PIER 421
- EXHIBIT E LOS FLORES CANYON PROXIMITY TO PLATFORM HOLLY
- EXHIBIT F AMORTIZATION OF ORIGINAL INVESTMENT
- EXHIBIT G AMORTIZATION OF VENOCO INVESTMENT
- EXHIBIT H AMORTIZATION OF VENOCO INVESTMENT WITH LLA PROJECT
- EXHIBIT I AMORTIZATION OF VENOCO INVESTMENT WITH EOF RELOCATED TO LFC
- EXHIBIT J AMORTIZATION OF VENOCO INVESTMENT AT A 5% RETURN ON CAPITAL
- EXHIBIT K AMORTIZATION OF VENOCO INVESTMENT AT A 14% RETURN ON CAPITAL
- EXHIBIT L AMORTIZATION OF VENOCO INVESTMENT WITH THE DOE/EIA HIGH PRICE FORECAST
- EXHIBIT M AMORTIZATION OF VENOCO INVESTMENT WITH THE DOE/EIA LOW PRICE FORECAST

## **LEGAL NOTICE**

The City of Goleta (the "City"), located in Santa Barbara County, California, retained Baker & O'Brien, Inc. ("Baker & O'Brien") to assist the City Attorney on existing and proposed non-conforming use regulations as they relate to termination procedures for oil and gas-related uses, as provided in the agreed *Contract Authorization for Non-Conforming Use Consulting Services* between Baker & O'Brien and the City, dated December 17, 2014. Except as provided in this agreement, Baker & O'Brien makes no warranties; either expressed or implied, and assumes no liability with respect to the use of any information or methods disclosed in this report.

The analysis, opinions, and findings in this report are based on Baker & O'Brien's experience, expertise, skill, research, analysis, discussions, and related work to date. In preparing this report, Baker & O'Brien has relied upon proprietary information and representations provided by the property owner, as well as other public and proprietary information available for this assignment. In the event that additional information should subsequently become available that is material to the conclusions presented herein, Baker & O'Brien reserves the right to supplement or amend this report. All conclusions, forecasts, and projections presented in this report represent Baker & O'Brien's best judgment utilizing its skill and expertise and are inherently uncertain due to the potential impact of factors or future events that are unforeseeable or which are beyond Baker & O'Brien's control.

Baker & O'Brien prepared this report for the sole benefit of the City. Any reproduction, distribution, or disclosure of this information is strictly prohibited without Baker & O'Brien's prior written authorization. Baker & O'Brien expressly disclaims all liability for the use, disclosure, reproduction, or distribution of this information by or to any third party.

## **EXECUTIVE SUMMARY**

Baker & O'Brien, Inc. ("Baker & O'Brien") has been retained by the City of Goleta California, (the "City") to assist the City Attorney on existing and proposed non-conforming use regulations as they relate to termination procedures for oil and gas-related uses. This report presents Baker & O'Brien's analysis of the Venoco Inc. ("Venoco") Ellwood Onshore Processing Facility ("EOF") for the purpose of determining an appropriate amortization period for the possible termination of a legally non-conforming use. The EOF is located within the City limits and is subject to the jurisdiction of the City's land use regulations.

Before the City's incorporation, the land on which the EOF is situated was rezoned as Recreation and Planned Residential by Santa Barbara County on September 16, 1990. As a result of the rezoning, the EOF became a legal non-conforming use under California law. Other oil and gas production facilities owned by Venoco, including Platform Holly and Pier 421, are situated offshore in State-regulated waters and are not generally subject to the zoning regulations of either Santa Barbara County or the City.

Since the City was incorporated in 2002, the EOF has continued to operate as a legal non-conforming use. Under California law, a municipality may require termination of a legal non-conforming use by one of two "constitutionally equivalent alternatives: it can eliminate the use immediately by payment of just compensation, or it can require removal of the use without compensation following a reasonable amortization period." California courts have determined whether the amount of time given to a property owner to terminate a non-conforming use was a reasonable amortization period for recoupment of its investment.

Baker & O'Brien previously prepared an amortization analysis of the EOF in 2001 for Santa Barbara County (the "SBC Study"). The SBC Study examined all of the oil and gas production facilities owned by Venoco (the "Ellwood Facilities") to produce oil and gas from the Ellwood leases. Based on historical data supplemented with contemporaneous estimates between 1964 and 2000, the SBC Study determined that the original investment cost for the

<sup>&</sup>lt;sup>1</sup> Tahoe Reg'l Planning Agency v. King, (1991) 233 Cal. App. 3d 1365.

Ellwood Facilities was amortized in 1990, assuming abandonment. The SBC Study is incorporated in this report by reference and in its entirety.

The purpose of this study is to update the SBC Study and to determine an appropriate amortization period for the EOF based on historical and forecasted capital investment in the Ellwood Facilities. This study considers historical information as presented in the SBC Study through 2000 and adds historical information between 2001 and the present. This study also considers recent estimates of potential abandonment and relocation costs for the EOF prepared by Venoco. The methodology used in this study to determine the amortization period is the same as presented in the SBC Study. Baker & O'Brien has updated certain economic assumptions used in the analysis, extended the analysis to include historical information from 2000 through 2015, and developed forecasts for investment costs and revenue from 2016 through 2030. Baker & O'Brien has also developed an Amortization Model to test the impact of key assumptions on the amortization period for the EOF.

We conclude that Venoco's original capital investment in the Ellwood Facilities was fully amortized by 2009, including estimated costs for abandonment. Therefore, capital investments and income after 2009 have no impact on the amortization period. Venoco plans to develop its Lease Line Adjustment project and has considered the relocation of the EOF outside of City limits, but neither initiative is material to the amortization period. Furthermore, current economic assumptions and forecasts of natural gas and crude oil prices are not material to the amortization period.

# **INTRODUCTION**

In 1964, the Atlantic Richfield Company ("ARCO") began development of an integrated operation to produce oil and gas from State Land Leases PRC 3242.1, 3120.1, and 280.1 (often referred together as the South Ellwood Field) and State Land Lease 421.1 (often referred to as the North Ellwood Field). The production operation originally included the Ellwood Onshore Processing Facility ("EOF") and Platform Holly, which were constructed between 1965 and 1967. In 1966, ARCO and the Mobil Oil Company ("Mobil") formed a joint venture as equal equity partners, with ARCO as the operator of the South Ellwood Field and the North Ellwood Field (the "Ellwood Leases"). In 1986, the joint venture purchased a nearby marine terminal and pipeline from successors to the Burmah Oil Company, which was used to ship Ellwood crude oil by barge to refineries. In 1993, ARCO sold its interest in the Ellwood operation to Mobil. In 1997, Venoco Inc. ("Venoco") acquired the Ellwood Leases, along with the oil and gas production facilities required to operate the leases (the "Ellwood Facilities") from Mobil.

This report presents Baker & O'Brien's analysis, opinions, and conclusions regarding the appropriate amortization period for the EOF. Venoco decommissioned and abandoned the marine terminal and pipeline between the EOF and the marine terminal in 2013, after installing Line 96 to deliver crude oil to markets. Other portions of the Ellwood Facilities, including Platform Holly, seep tents, and Pier 421, are not located in the City and are regulated under the jurisdiction of the California State Lands Commission ("CSLC").

The EOF is essential to the operations of the other Ellwood Facilities, which cannot continue to operate without the EOF, either in place or relocated outside of City limits. For this reason, the amortization period for the EOF alone is assumed to be the same as for the Ellwood Facilities as a whole. Therefore, this amortization analysis considers capital investment and income for the Ellwood Facilities to determine an appropriate amortization period for the EOF.

Baker & O'Brien consultants visited the Ellwood Facilities, including the EOF, Platform Holly, and Line 96, and met with representatives of Venoco to discuss current operations and field development plans in February 2015. In addition, we reviewed public and proprietary information about the Venoco operation, including information and documents provided to us by Venoco, the City, Santa Barbara County, the CSLC, and the California Department of

Conservation's Division of Oil, Gas, and Geothermal Resources ("DOGGR"). Documents considered in developing our analysis and preparing this report are listed in **Exhibit A**.

The analysis and the conclusions presented in this report rely upon information available at the time that this report was issued. Baker & O'Brien reserves the right to amend or supplement this report if additional information should subsequently become available that would materially change the analysis or conclusions presented herein.

## **ELLWOOD FACILITIES**

The EOF is located within the City limits and is subject to the City's zoning and land use regulations. In 1990, the EOF became a legal non-conforming use after the property on which it is located was rezoned by the County of Santa Barbara as Recreation and Planned Residential. Since incorporation of the City in 2002, the EOF has continued to operate as a legal non-conforming use. Other oil and gas production facilities owned by Venoco, including Platform Holly, Pier 421, and seep tents are located on State Lands under CSLC jurisdiction, and the City has no regulatory authority over these facilities. Portions of a pipeline between Pier 421 and EOF may be within the City's jurisdiction, but the pipeline does not appear to have been identified as a non-conforming use. The locations of the various Ellwood Facilities relative to the City are presented in **Exhibit B**.

#### **HISTORICAL OVERVIEW**

Venoco has produced natural gas and crude oil from the Ellwood Leases since 1997. The South Ellwood field is located about two miles offshore, extends along the coastline, and is produced from Platform Holly. The North Ellwood field runs along the shoreline and has been produced from Pier 421. Raw natural gas and crude oil emulsion from the Ellwood Leases are both processed at the EOF to produce pipeline-quality natural gas and Ellwood crude oil.

Production rates from the Ellwood Leases averaged between 2,000 and 2,500 barrels per day ("B/D") of crude oil between 2000 and 2010. Venoco represents that the low historical production rates resulted from two significant factors:

- <u>Closure of the Ellwood Oil Terminal</u>: Venoco leased the Ellwood Oil Terminal from the University of California, Santa Barbara ("UCSB"). The lease agreement was scheduled to terminate in 2016 and Venoco was notified that the lease would not be extended. With no marine terminal, Venoco would have had no means to deliver crude oil to customers and Platform Holly would be shut-in. Therefore, there was no incentive to increase production rates until Line 96 was put into operation in 2012.
- Failure to Approve a Full Field Development program: Venoco representatives have claimed that Venoco was unable to get its "Full Field Development" program

approved. Without approval for this program, there was no opportunity to significantly increase production rates.

By approaching elements of the Full Field Development program as separate projects, Venoco was able to complete Line 96 before closure of the marine terminal, obtain approvals to produce oil from Pier 421, and seek approvals for extending the South Ellwood Field lease boundaries to produce more oil from Platform Holly. However, all of these plans depend upon the continued operation of the EOF as a legal non-conforming use.

#### **EXISTING FACILITIES**

The existing Ellwood Facilities include the EOF, Line 96, Platform Holly, and Pier 421. Baker & O'Brien consultants toured the Ellwood Facilities and met with Venoco management representatives to discuss the condition, capabilities, and limitations of these facilities.

#### **ELLWOOD ONSHORE FACILITY**

The EOF is located within City limits on Hollister Avenue, just off of Highway 101. The EOF is bordered on the east by the Sandpiper Golf Club, on the north by Hollister Avenue, on the west by the Bacara Resort and Spa ("Bacara"), and on the south by the Pacific Ocean. The EOF has minimal visual exposure to Hollister Avenue and cannot be seen from Highway 101. Lush perennial vegetation provides a visual boundary between the EOF and its neighbors. Hollister Avenue extends beyond the EOF along the Bacara property to the gate for the Ellwood Pier, although there is minimal traffic on this road. While we were able to identify the EOF from the sea as we travelled by crew boat to Platform Holly, the EOF has a relatively low profile in comparison to Bacara and other landmarks. An aerial photograph of the EOF is presented in Exhibit C.

Platform Holly delivers raw gas to the EOF via a six-inch, subsea pipeline. The raw gas is delivered directly to the EOF gas treating facilities in order to remove water, hydrogen sulfide, carbon dioxide, and condensable hydrocarbons (propane and heavier components). The treated natural gas is compressed for injection into the Southern California Gas ("SCG") pipeline. Propane and butane condensed from the raw gas are sold as Liquefied Petroleum Gas ("LPG"). Natural gas liquids ("NGL"), including pentanes and heavier components, are also condensed

from the raw gas and injected into the Ellwood crude oil. Hydrogen sulfide is removed and converted to elemental sulfur.

The EOF has also processed small quantities of oil and gas from subsurface "seeps," where gas and oil naturally leak from underground formations. Previously, Venoco operated subsea "seep tents" that collect and recover oil and gas released from natural seeps. Venoco does not currently recover seeps because production to the seep tents is nil, which Venoco attributes to increased oil production from Platform Holly.

The EOF delivers four products for sale to third parties: natural gas, crude oil, LPG, and sulfur.

- <u>Natural Gas</u>: Natural gas production meets SCG pipeline quality requirements, including a gross heating value of 1,100 British thermal units per cubic foot ("Btu/cf"). The pipeline-quality gas is sold into the SCG pipeline through a Lease Automatic Custody Transfer ("LACT") meter adjacent to the EOF. However, a significant portion of the natural gas produced at the EOF is returned to Platform Holly for use in compressor engines and the flare pilot.
- <u>Crude Oil</u>: Ellwood crude oil may be characterized as heavy-sour crude oil, with a typical quality of 22°API,<sup>2</sup> 4% total sulfur, and a Reid Vapor Pressure ("RVP") of eight pounds per square inch ("psi"). Ellwood crude oil is delivered through a LACT meter at the EOF to Line 96. Ellwood crude oil also contains all of the NGL recovered from natural gas processing, which is injected into the crude oil through a separate LACT. At the junction of Line 96 and AAPL, Ellwood crude passes through a second custody transfer meter. AAPL can take the Ellwood crude oil north for delivery to a refinery in Santa Maria or south to Los Angeles area refineries.
- <u>LPG</u>: LPG is a mixture of propane and butanes, which are stored and transported in pressurized tanks at ambient temperatures. LPG meets certain compositional requirements, and contains no hydrogen sulfide or water. LPG is sold in truckload quantities or is injected into crude oil up to the pipeline RVP limit.

Page 8

<sup>&</sup>lt;sup>2</sup> The American Petroleum Institute ("API") scale is used to measure the specific gravity of crude oil.

• <u>Sulfur</u>: Sulfur is produced as a non-toxic sulfur cake, containing about 65% elemental sulfur and 35% water. This material is sold in truckload quantities to fertilizer companies in Bakersfield for use as a soil amendment and plant nutrient.

The EOF had operated under an Abatement Order issued in 1999 by the Santa Barbara County Air Pollution Control District ("APCD") following several hydrogen sulfide releases. After meeting all obligations of the Abatement Order in 2009, Venoco has continued to operate the facility under a rigorous preventive maintenance program to meet safety and environmental requirements. Venoco represents that the EOF now complies with API Recommend Practice 14C.<sup>3</sup> The EOF is well-instrumented with monitoring and alarm systems for hydrogen sulfide, Lower Explosion Limit ("LEL"), Reactive Organic Compounds ("ROC"), and fire. In addition, monthly and annual inspections of pipe thicknesses are conducted at the EOF, with pipeline replacements scheduled on a preventative basis.

The EOF operates a deep-injection well on the property for disposal of produced water, which is permitted by the DOGGR. Produced water is pumped more than 5,600 feet below ground level. The capacity is rated to be 3,000 B/D of water. The water injected into the well is classified as a Class 2 Oil Field Waste since it has been separated from crude oil. Sanitary wastewater is delivered to the City treatment plant and has not been injected into the deep-well.

Storm water at the EOF is collected, tested, and discharged to the sea if it meets all regulated limits. If storm water does not meet regulated limits, it is hauled by truck from the site for further processing. Collected storm water is sampled three times each year. In recent years, storm water accumulation has been minimal due to continuing drought conditions, and there has been no need for disposal of storm water.

The EOF obtains firewater from lagoons on the neighboring Sandpiper Golf Club. Since there has not been a fire at the EOF since the 1980s, the only need for firewater has been for testing purposes.

The Line 96 project included installation of a pipeline pig launcher, which is located at the EOF. Following the start-up of Line 96, a new NGL injection skid was installed at the EOF

<sup>&</sup>lt;sup>3</sup> <u>Recommended Practice for Analysis, Design, Installation, and Testing of Basic Surface Safety Systems for Offshore Production Platforms.</u>

that is used to inject produced NGL into the Ellwood crude oil product. All custody transfer meters are proven monthly.

Venoco installed a new power cable between the EOF and Platform Holly in the summer of 2013, which replaced a cable that was originally installed in 1969. The new cable is about four inches in diameter, armored, and laid on the seabed with mat covering a portion of its length.

Operating costs for the EOF are dominated by costs for electrical power. Power is used at the EOF for processing natural gas and crude oil, and is delivered from the EOF to Platform Holly for operation of equipment. A meter located in the EOF control room prominently displays the month-to-date kilowatt hours.

At the time of our visit, the EOF was in clean and orderly condition and appeared to be well-maintained. Venoco representatives described significant improvements that had occurred since 2010. Idle equipment appeared to have been preserved, subject to detailed mechanical inspection. While Baker & O'Brien did not perform an environmental, health, and safety ("EHS") audit, we noted that appropriate training was provided for visitors, alarm systems were demonstrated, and no EHS hazards were observed during our visit.

#### **LINE 96**

Line 96 began operation in 2012, prior to shut down and abandonment of the Ellwood Oil Terminal and an interconnecting pipeline between the EOF and the marine terminal. The right-of-way for Line 96 runs west from the EOF along Highway 101. Line 96 follows Highway 101 for a distance of about 9 miles, where it connects to AAPL on private property about one-half mile west of Las Flores Canyon.

Ellwood crude oil is injected into Line 96 at the LACT meter for CSLC lease accounting. There are pressure monitoring stations and shut-off valves at approximately one-mile intervals along Line 96. Line 96 has an easement for a pigging station at the termination site. An interconnection and custody transfer meter between the pigging station and AAPL provides for injection of Ellwood crude oil into the AAPL.

#### **PLATFORM HOLLY**

Platform Holly is located approximately two miles offshore in State of California waters. The CSLC regulates the use of all submerged land from the mean high-tide line to three miles from shore. Other offshore platforms observed in the area are farther than three miles offshore and are located in Federal waters.

Platform Holly and other offshore platforms are accessed by crew boat from the Ellwood Pier, which is located west of Bacara. Venoco has an easement to use a portion of the roadway on Bacara property between the EOF and the Ellwood Pier. The Ellwood Pier is owned and maintained by CSLC and is used exclusively by Venoco and ExxonMobil. Crew boats are operated by contractors to shuttle workers to and from Platform Holly. As we approached Platform Holly by crew boat, an oily sheen was observed on the water and the odor of petroleum was noticeable. Venoco representatives attributed the free oil to naturally occurring seeps from the ocean floor. Notwithstanding the sheen on the water, wildlife was abundant on and around the platform, including sea lions, ducks, gulls, and pelicans.

Platform Holly is a medium-size drilling and production platform that consists of 30 "slots" or wellheads. The platform was originally designed to serve only as a production platform and a portable jack-up drilling rig was brought to the site to drill wells as needed. A permanent drilling rig was first installed on the platform in 1987, and the platform is currently used to drill one or two wells each year.

The platform recovers a mixture of natural gas, crude oil, and water from wells utilizing gas lift and ESPs. Produced gas, hydrocarbon liquids, and water are separated on the platform. Produced gas is recompressed for gas-lift or sent to the EOF for processing. A portion of the produced water is re-injected into the crude oil to produce a crude oil emulsion, which is sent to the EOF for processing. The remainder of the water is re-injected into the wells. The EOF returns pipeline-quality gas and supplies electrical power to Platform Holly. About two-thirds of gas production is used at the platform for gas-lift and as fuel for compressor engines. The platform is currently producing 3,500 to 4,000 B/D of oil and 1.0 to 1.5 million standard cubic feet per day ("MMScf/D") of pipeline-quality natural gas to sales.

The Loading/Landing Deck is the top level of Platform Holly, where the helicopter pad and the drilling rig are located.

The Drilling Deck is the level below the Loading/Landing Deck, where drilling equipment, the crane, and gas compressors are located. Two large compressors driven by natural gas engines are used to compress gas for re-injection into the wells and for transporting raw gas to the EOF. A flare extends over the water from the northeast corner of the Drilling Deck. At the time of our visit, there was no drilling activity on the platform.

The Mezzanine level is located between the Drilling Deck and the Production Deck. This level houses offices and oil and water surge tanks.

The Production Deck is the next major level below the Drilling Deck. The Production Deck includes "Christmas trees" for each of the 30 wells, chemical injection pumps, gas-oil-water separation equipment, the control room, a switchgear room, and the galley. The switchgear room houses the original motor control center, which currently delivers power to the production and processing equipment. An emergency diesel engine/generator package is also located in the switchgear room. New motor control centers have been installed on the Production Deck for the ESPs and drilling equipment.

The platform is currently certified to withstand a 500 year seismic event with full drilling loads, in accordance with CSLC requirements. The jacket is cleaned and inspected annually. Structural components are subject to continuous maintenance, including inspection and painting over an annual cycle. During our visit, a crew was inspecting, preparing, and painting the lower jacket structure between the waterline and the Production Deck.

The platform's operations are controlled by a programmable logic control system and monitored from computer screens in the platform control room. During our site visit, a test of the different platform alarm systems was conducted, including alarms for fire, ROC, hydrogen sulfide, and abandon-platform. The ROC and hydrogen sulfide alarms are repeated at the EOF and the APCD for monitoring purposes. Noise levels are tested on a quarterly basis to meet regulatory requirements.

At the time of our visit, Platform Holly was in good condition, appeared to be well-maintained, and has had significant investment since 2000. Some equipment on the platform had been removed from service for some time and effectively abandoned in place. However, additional improvements are planned in the near future, including new office space, a new galley, and an additional ESP. While Baker & O'Brien did not perform an EHS audit, we noted that appropriate training was provided for visitors, alarm systems were demonstrated, and no EHS hazards were observed during our visit.

#### **PIER 421**

Pier 421 is located on the beach about one-half mile east of the EOF. Pier 421 includes two physical piers: Pier 421-1 is the western structure and is used for water injection; Pier 421-2 is the eastern structure and is used for crude oil production. Neither of the Pier 421 structures is within City limits. Venoco has received permits from the CSLC to resume oil production at Pier 421-2, which would be processed at the EOF. However, wells at both piers are currently plugged, and environmental review of the project is currently being litigated. An aerial photograph showing the relative locations of Pier 421 and the EOF is presented in **Exhibit D**.

#### **FUTURE DEVELOPMENT**

During a meeting with management representatives, Venoco provided insight regarding its current development plans. Venoco highlighted the importance of the Ellwood development to the future of the company, stating that "Ellwood is the company." Company representatives reviewed the current development plan with respect to expected costs and benefits from continued development of Venoco's Ellwood Leases.

#### **ELLWOOD LEASE LINE ADJUSTMENT PROJECT**

Venoco's original Full Field Development program was presented in an application to the CSLC in 2000. The basis for the Full Field Development program was to modify Venoco's original lease by extending the lease boundary eastward to include the entire South Ellwood reservoir. While the CSLC is prohibited by State law from granting new leases for exploration and development of offshore oil fields, the CSLC may approve modifications to existing offshore leases to incorporate a contiguous reservoir. Venoco applied for modification of its South Ellwood lease so that it could drill beyond its original lease boundary from Platform Holly.

The Full Field Development program envisioned a variety of individual projects, including new horizontal wells, a new crude oil pipeline to AAPL, a new power cable to Platform Holly, and other infrastructure. Since 2009, Venoco has been successful in obtaining permits and implementing elements of the Full Field Development program as separate projects, including Line 96 and replacement of the electrical power cable.

#### **PIER 421 PROJECT**

Venoco described a project to reactivate oil production from Pier 421, which will include: inspection and work-over of the existing oil well on Pier 421-2; installation of an ESP to produce oil from that well; "slip-lining" of the underground pipeline between Pier 421-2 and the EOF for mechanical integrity; decommissioning and plugging of the water injection well at Pier 421-1; and removal of Pier 421-1. No drilling is required to reactivate the oil well.

In December 2014, CSLC approved the EIR for the project and the project received permits. Venoco's lease requires it to produce oil from Pier 421 in order to maintain the lease in effect. Subsequently, the City wrote a letter to the CSLC objecting to the project and later filed a lawsuit under the California Environmental Quality Act ("CEQA") alleging that the EIR was inadequate. Venoco offered no outlook as to when the CEQA challenge would be resolved.

#### **EOF CLOSURE**

Venoco management representatives provided insight regarding removal of the EOF as a non-conforming use. Company representatives discussed a variety of challenges that would be presented if the EOF were to be closed or relocated outside of the City limits. These challenges are of two types: 1) decoupling the integrated operation of Platform Holly and the EOF; and 2) treatment of produced gas and liquids to meet market requirements. Venoco noted that it was in the process of evaluating these issues and would be issuing a comprehensive report in 2015.

#### **OPERATION OF PLATFORM HOLLY**

Removal or relocation of the EOF would have significant impact on Platform Holly, since the EOF supplies natural gas and electrical power to the platform. In addition, real-time operating data is transmitted from Platform Holly to local agencies through a communications node at the EOF.

Platform Holly is required by its permits to use pipeline quality natural gas in compressor engines and the flare, which is supplied from the EOF. Pipeline quality natural gas is dry, free of sulfur, and free of heavy hydrocarbons. If the EOF were to be removed or relocated, Venoco would have two potential options to supply natural gas to Platform Holly:

- Install gas treating equipment on Platform Holly to provide sufficient natural gas to operate the platform.
- Deliver natural gas to Platform Holly from a commercial natural gas pipeline.

Platform Holly depends upon electrical power provided by the EOF. The EOF does not generate power, but delivers electrical power received from the local power company, Southern California Electric Power ("SCE"), through a power cable to the platform.

Platform Holly provides operating data to the EOF and local agencies, including safety and environmental alarms and notifications, through a fiber-optic cable that runs between the two facilities. The fiber-optic cable is built into the new power cable that was recently installed.

### TREATMENT OF PRODUCED GAS AND LIQUIDS

In order to continue operation of Platform Holly, Venoco would need to transfer the EOF operations for treatment of produced gas and liquids to an existing plant or a newly constructed plant outside of the City limits. Las Flores Canyon ("LFC") is one of two facilities currently approved by Santa Barbara County for this purpose. LFC is currently owned by ExxonMobil and is located about 9 miles northwest of Platform Holly. Challenges include: 1) installing pipelines to deliver produced gas and liquids to LFC; 2) the capacity of the LFC facilities to take produced gas and liquids from Platform Holly; and 3) disposal of produced water. An aerial photograph that shows the locations of Platform Holly and LFC is presented in **Exhibit E**.

Delivery of produced gas and liquids to LFC would involve either construction of new subsea pipelines and/or repurposing of existing subsea and land pipelines. The routing of new private pipelines involves significant hurdles with respect to obtaining permits, approvals, and right-of-ways. Subsea pipelines must be installed to preserve environmental integrity during construction and during long-term operation.

## **AMORTIZATION METHODOLOGY**

Under California law, a municipality may require termination of a legal non-conforming use by one of two "constitutionally equivalent alternatives: it can eliminate the use immediately by payment of just compensation, or it can require removal of the use without compensation following a reasonable amortization period." California courts have determined whether the amount of time given to a property owner to terminate a non-conforming use was a reasonable amortization period for recoupment of its investment.

The land on which the EOF and marine terminal are situated was rezoned by Santa Barbara County on September 16, 1990, as Recreation and Planned Residential. As a result, the EOF, marine terminal, and interconnecting pipeline became legal non-conforming uses. With incorporation of the City in 2002, the EOF, marine terminal, and interconnecting pipeline located within the City limits became subject to City permitting requirements and land use regulations. The marine terminal and interconnecting pipeline were shut down and abandoned in 2013, after Line 96 was placed in service. The EOF has continued to operate as a legal non-conforming use. The City zoning ordinance prevents non-conforming uses and structures from being enlarged, expanded, or extended, or being used as grounds for adding other structures or uses prohibited by the district in which the nonconformity is located.<sup>5</sup>

Typically, only capital investments made prior to the rezoning of a property are considered for amortization. Investments made after the use became non-conforming are, by law, done at the landowner's risk. However, the City can consider such investments in determining an appropriate amortization period. For the purposes of this report, the amortization period is defined as the time required for recovery of Venoco's capital investment along with a reasonable rate of return on that investment.

Baker & O'Brien prepared an amortization analysis of the Ellwood Facilities in 2001 for Santa Barbara County. In the SBC Study, historical data was supplemented with contemporaneous estimates of original investment and revenues between 1964 and 2000 to

<sup>&</sup>lt;sup>4</sup> Tahoe Reg'l Planning Agency v. King, (1991) 233 Cal. App. 3d 1365.

<sup>&</sup>lt;sup>5</sup> City of Goleta Zoning Ordinance Division 9.

<sup>&</sup>lt;sup>6</sup> County of Santa Barbara Energy Division Ellwood Amortization Analysis, October 2001.

determine an appropriate amortization period for the Ellwood Facilities. The SBC Study is incorporated in this report by reference and in its entirety.

The purpose of this study is to update the SBC Study and to determine an appropriate amortization period for the EOF based on Venoco's capital investment, with analysis of historical and forecast capital investments in the Ellwood Facilities since 1997. This study also considers recent estimates of abandonment costs and potential relocation costs for the EOF prepared by Venoco. Historical information through 2000 and the methodology used to determine the amortization period are the same as presented in the SBC Study. Baker & O'Brien has updated certain economic assumptions used in the analysis, extended the analysis to include historical information from 2000 through 2015, and developed forecasts for investment costs and revenue from 2016 through 2030. Baker & O'Brien has also developed an Amortization Model to test the impact of key assumptions on the amortization period for the EOF.

#### **AMORTIZATION MODEL**

The Amortization Model organizes available historical data on oil and gas production, revenues, costs, and investments for the Ellwood Facilities into a format which facilitates the determination of an amortization period in a variety of scenarios. The Amortization Model is a discounted cash flow model that calculates cash available from operation of the Ellwood Facilities each year after allowances for operating costs, income taxes, and sustaining capital investments. In this analysis, when the internal rate of return for the net after-tax cash flows exceeds a fair rate of return on capital, the capital investment has been amortized.

The Amortization Model calculates net cash flow after taxes from the Ellwood Facilities on an annual basis. Revenues are calculated net of all royalties. Operating costs, which consist of direct costs (both fixed and variable) and indirect costs (such as corporate general and administrative expenses, property taxes, and production taxes) are deducted from revenues. Depreciation of capital investment is calculated for the sole purpose of estimating state and federal income taxes, but depreciation is not subtracted from cash flow. Historical interest expenses and financing costs have been included in the analysis. The net after-tax cash flow is determined by subtracting income taxes and capital expenditures from operating income.

To determine an appropriate amortization period, the Amortization Model compares the internal rate of return for the project, calculated cumulatively for each year in the analysis, to a fair rate of return on capital. The end of the amortization period is determined as the year in which the internal rate of return meets or exceeds the fair rate of return on capital. For this analysis, a fair rate of return is considered to be the weighted average cost of capital ("WACC") for oil and gas exploration and development companies. Estimates of the WACC for oil and gas companies similar to Venoco are available from various public sources. Industry sector WACCs ranged from about 8% to about 12% near the time when Venoco purchased the Ellwood Facilities. Generally, a higher fair rate of return on capital extends the amortization period.

In addition to determining the appropriate amortization period, the Amortization Model is used to test the impact of key assumptions on the amortization period. We have evaluated the impact of abandonment and relocation costs on the amortization period, the impact of the LLA Project, variability in prices for natural gas and crude oil, and a range of fair returns on capital.

#### **CAPITAL INVESTMENT**

The capital investment for the Ellwood Facilities was determined from historical financial and technical data available from ARCO, Mobil, and Venoco. Capital investments until 2000 are documented in the SBC Study. Capital investments since 2000 were provided by Venoco for this study.

#### **ORIGINAL INVESTMENT**

The original capital investment until the time that the property became a legal non-conforming use is one basis for an amortization analysis. The total original investment cost for the Ellwood Facilities, between 1964 and 1990, was determined from historical financial and technical data available from ARCO and Mobil. Capital investments to be amortized as original capital investment are documented in Appendix C of the SBC Study.

An alternative basis for an amortization analysis is the original capital investment by the current property owner. Venoco purchased the Ellwood Facilities in 1997 for approximately \$16 million.

#### SUSTAINING CAPITAL INVESTMENT

Sustaining capital investment is required for every oil and gas facility to maintain the capabilities of the facility to generate income. These investments are needed to replace equipment and components that have reached end-of-life and to make improvements that have no direct economic benefits, such as those mandated to meet regulatory, health, or safety requirements. For the Ellwood Facilities, sustaining capital investment includes costs for workovers of producing wells and replacement of compression and separation equipment. For this analysis, sustaining capital investment is considered to be similar to maintenance, since this investment is periodic and cumulative in maintaining the operation of the Ellwood Facilities. The key difference between sustaining capital investment and maintenance expenses in this analysis is the impact on income taxes from depreciation of capitalized replacements.

Venoco provided detailed data on major maintenance at South Ellwood during 1997 to 2014. These costs were identified as Surface Repairs, Surface Special Work, Subsurface Repairs, and Subsurface Special Work. We have included sustaining capital investment and maintenance expenses in the Amortization Model that are consistent with Venoco's historical practice.

#### **DEPRECIATION**

The Amortization Model incorporates calculations of depreciation of drilling costs and capitalized expenditures for the purpose of estimating income taxes. Depreciation is calculated using a four-year, straight-line depreciation schedule for drilling costs. For capital expenditures, depreciation is calculated using the Internal Revenue Service Modified Accelerated Cost Recovery System ("MACRS") method and its definitions to determine applicable class lives and recovery periods.

Asset Class 13.2 includes "assets used by petroleum and natural gas producers for drilling wells and production of petroleum and natural gas, including gathering pipelines and related storage facilities" as well as "petroleum and natural gas offshore transportation facilities used by producers and others consisting of platforms (other than drilling platforms...), compression or pumping equipment, and gathering and transmission lines to the first onshore transshipment facility." Onshore assets, including "separation equipment, compression or pumping equipment, and liquid holding or storage facilities," are also included in this class.

Asset Class 13.2 has a Class Life of 14 years and is eligible for use of a seven-year MACRS depreciation schedule.

Asset Class 49.23 covers "*Natural Gas Production Plant(s)*," which would include the natural gas treating facilities at the EOF. Asset Class 49.23 has a Class Life of 14 years and is eligible for the seven-year MACRS depreciation schedule.

#### **INCOME ANALYSIS**

Historical revenues and operating costs were evaluated to determine the actual internal rate of return on investment achieved by the Ellwood Facilities. The following summarizes the factors contributing to income of the Ellwood Facilities.

#### **REVENUES**

Revenue from the Ellwood Facilities is determined from the volumes and prices of crude oil, natural gas, LPG, and NGL sold from the EOF. Limited historical production data was available from Venoco, which was supplemented with production data obtained from public sources. Historical information available from the California Department of Conservation was used to determine Ellwood production volumes of crude oil, natural gas, and NGL from 1966 to 2014. For periods after 2014, the forecast for production volumes of crude oil, natural gas, and NGL is based on estimates provided by Venoco in its LLA Project.

Historical prices for Ellwood crude oil were determined based upon discounts to publicly available market assessments of prices for West Texas Intermediate ("WTI") crude oil. Based on location and quality factors, prices for South Ellwood crude oil are estimated to be the lower of: a) 43.6% of the price for WTI crude oil; or b) the price of WTI less a discount of \$8.31 per barrel.

Historical prices for Ellwood natural gas were compared to the publicly available Southern California Border price assessment for natural gas to determine typical discounts or premiums. Prior to 1993, Ellwood natural gas prices are estimated using the United States ("U.S.") average price of natural gas at the wellhead reported by the U.S. Department of Energy's Energy Information Agency ("DOE/EIA"). Between 1993 and 2014, Ellwood natural gas prices are estimated as the average Southern California Border price plus a premium of 9.0%.

Future commodity price projections in the Amortization Model are based on forecasts prepared by the DOE/EIA. The DOE/EIA publishes an annual outlook that provides benchmark price forecasts for natural gas at Henry Hub and WTI crude oil through 2040. Ellwood natural gas is projected to sell at a premium of \$0.05 per million British thermal units ("Btu") to DOE/EIA forecast prices for natural gas at Henry Hub. Ellwood crude oil is projected to sell at a discount of \$8.31 per barrel to DOE/EIA forecast prices for WTI crude oil.

#### **OPERATING COSTS**

Operating costs for the Ellwood Facilities include labor, utilities, operating materials, maintenance materials, spare parts, office leases, general and administrative expenses, insurance, property taxes, and permits. Baker & O'Brien estimated operating costs for periods when historical information was not available, based on our experience with similar crude oil and natural gas production and treating facilities.

Forecasts for fixed and variable operating costs are based upon Venoco's historical costs. Fixed operating costs were adjusted for inflation using the Nelson-Farrar Labor Cost Wages Index. Variable operating costs were restated in terms of the cost per barrel of crude oil or the cost per million cubic feet of natural gas and applied to forecasted production volumes.

#### **CHANGES TO THE ORIGINAL STUDY**

This study includes changes to certain cash flow assumptions in the SBC Study. These changes have no material effect on the amortization period determined in the SBC Study, and include the following:

• Escalation rates: The SBC Study assumed an escalation rate of 3%. This analysis considers several escalation rates, each of which are applied to specific categories of expenditures. In particular, the Personal Consumption Expenditure ("PCE") Chain Deflator is a general measure of inflation in goods and services published by the U.S. Department of Commerce, Bureau of Economic Analysis ("BEA"). The PCE has exhibited an annual compounded growth rate of about 1.9% over the past 10 years and is projected to be 1.5%. Lower escalation rates result in less cash flow over time,

<sup>&</sup>lt;sup>7</sup> DOE/EIA Annual Energy Outlook 2015, April 14, 2015

and represent a conservative assumption for purposes of determining the amortization period.

• Price Forecasts: The SBC Study forecasted natural gas and crude oil prices based on New York Mercantile Exchange ("NYMEX") futures contract prices for WTI crude oil and natural gas delivered at Henry Hub (commonly referred to as "strip" prices). Strip prices are considered to be useful for short-term price forecasting, but have become less reliable for long-term price forecasting due to limited liquidity in contracts beyond 18 to 24 months. This study forecasts crude oil and natural gas prices based upon long-term forecasts published by the DOE/EIA, which consider a variety of impacts on the supply and demand of crude oil and natural gas. In any case, the impact of this change on the amortization period is not material since the amortization period does not extend beyond the historical period.

#### **SCENARIO ANALYSIS**

The Amortization Model was used to: a) confirm the amortization period reported in the SBC Study; and b) determine an appropriate amortization period based on the amortization of Venoco's original capital investment. Each of these cases was also evaluated with amortization of estimated abandonment costs in the year after the original capital investment was amortized. These cases assume that production volumes follow recent trends and do not incorporate major new developments, such as the LLA Project. These cases also include historical levels of operating expenses and sustaining capital investment.

The appropriate amortization period was tested by recalculating the period using alternative assumptions. These tests included the following: adding costs and benefits related to the LLA Project; adding costs for relocation of the EOF outside of the City limits; changes in the fair return on capital investment; and alternative price forecasts.

## **DETERMINATION OF AMORTIZATION PERIOD**

This study determines an appropriate amortization period for the EOF based upon amortizing capital investment with after-tax cash flow generated by the Ellwood Facilities. The EOF is essential to the operations of the other Ellwood Facilities, which cannot continue to operate unless the EOF operates in place or is relocated outside of City limits. The amortization period for the EOF alone is assumed to be the same as that for the Ellwood Facilities as a whole. Conclusions of this study are summarized below.

#### **ORIGINAL INVESTMENT ANALYSIS**

The SBC Study considered amortization of the original capital investment in the Ellwood Facilities by ARCO and Mobil. This study, with updated assumptions, confirms that the original capital investment in the Ellwood Facilities was amortized by 1987. If estimated costs for abandonment of the Ellwood Facilities are included, the amortization period is extended until 1990. **Exhibit F** shows the cumulative internal rate of return and amortization period for the original investment in the Ellwood Facilities.

#### **VENOCO INVESTMENT ANALYSIS**

This analysis considers amortization of Venoco's capital investment to acquire the Ellwood Facilities in 1997, well after the land was rezoned and the legal non-conforming use was established. This study concludes that Venoco's capital investment in the Ellwood Facilities was amortized by 2007. If estimated costs for abandonment of the Ellwood Facilities are included, the amortization period is extended until 2009. **Exhibit G** shows the cumulative internal rate of return and amortization period for Venoco's investment in the Ellwood Facilities.

### **SCENARIO ANALYSIS**

A number of key variables in this analysis were evaluated using the Amortization Model to determine whether other circumstances may result in later amortization of Venoco's costs. The impact of these variables on the amortization period is summarized as follows:

- <u>LLA Project</u>: Adjustments to the analysis to evaluate the LLA Project include allowance for new capital investment to drill wells and incremental amounts of sustaining capital investment. These costs are offset by increased revenues with higher crude oil production. Addition of the LLA Project to the analysis does not extend the amortization period since all of the costs and benefits related to the LLA Project would occur in the future, long after Venoco's capital investment has been amortized. **Exhibit H** shows the cumulative internal rate of return and amortization period for Venoco's investment in the Ellwood Facilities with the LLA Project.
- <u>EOF Relocation</u>: Adjustments to the analysis to evaluate the relocation of the EOF to LFC include capital investment to establish the new operation, construction of pipelines from Platform Holly to LFC, and modifications to continue operation of Platform Holly without the EOF. Costs for relocation of the EOF do not extend the amortization period since all of the costs for relocation occur in the future, long after Venoco's capital investment has been amortized. **Exhibit I** shows the cumulative internal rate of return and amortization period for Venoco's investment in the Ellwood Facilities with relocation of the EOF to LFC, using the highest estimated cost.
- Fair Return on Capital: The amortization period is not materially sensitive to the fair return on capital. Within a range of 8% to 12% fair return on capital, the investment including abandonment is amortized in 2009, plus or minus six months. The investment including abandonment is amortized between 2006 and 2008, if the fair return on capital is between 5% and 14%. Exhibit J shows the cumulative internal rate of return and amortization period for Venoco's investment compared to a fair return on capital of 5%. Exhibit K shows the cumulative internal rate of return and amortization period for Venoco's investment compared to a fair return on capital of 14%.
- <u>Price Forecasts</u>: The DOE/EIA provides three price forecasts for crude oil and natural gas: a Reference Case, which assumes that historical market forces restore the equilibrium global supply and demand for crude oil; a High Price forecast; and a Low Price forecast. The *Annual Energy Outlook 2015* was issued after the collapse in

crude oil prices in late 2014, and includes a Reference Case forecast for WTI crude, which extends from \$52.72 per barrel in 2015 to \$99.48 in 2030, and \$135.67 in 2040 (all real prices in 2013 dollars). The alternative price forecasts do not extend the amortization period since these impacts occur in the future, long after Venoco's capital investment has been amortized. **Exhibit L** shows the cumulative internal rate of return and amortization period for Venoco's investment using the DOE/EIA High Price forecast of \$115.35 in 2015 to \$187.54 in 2030 (real 2013 dollars). **Exhibit M** shows the cumulative internal rate of return and amortization period for Venoco's investment using the DOE/EIA Low Price forecast of \$45.85 in 2015 to \$62.80 in 2030 (real 2013 dollars).

#### **CONCLUSION**

Venoco's capital investment in the Ellwood Facilities and estimated costs for abandonment were fully amortized by 2009. Capital investment and cash flow subsequent to 2015 do not change the amortization period. Future actions do not change the amortization period, such as development of Venoco's LLA Project or relocation of the EOF outside of City limits. Alternative economic assumptions do not have a material impact on the amortization period, including escalation rates, the fair return on capital, and price forecasts.

## **LIST OF EXHIBITS**

Exhibit A: List of information Considered

**Exhibit B:** Locations of Ellwood Facilities

**Exhibit C:** Ellwood Onshore Facility

Exhibit D: Pier 421

**Exhibit E:** Los Flores Canyon Proximity to Platform Holly

**Exhibit F:** Amortization of Original Investment

Exhibit G: Amortization of Venoco Investment

Exhibit H: Amortization of Venoco Investment with LLA Project

Exhibit I: Amortization of Venoco Investment with EOF Relocated to LFC

Exhibit J: Amortization of Venoco Investment at a 5% Return on Capital

Exhibit K: Amortization of Venoco Investment at a 14% Return on Capital

Exhibit L: Amortization of Venoco Investment with the DOE/EIA High Price Forecast

Exhibit M: Amortization of Venoco Investment with the DOE/EIA Low Price Forecast

### **EXHIBIT A**

### **Documents Considered**

CSLC/Bankline Oil	October 22, 1949	Public
TS Bishop/Bankline Oil	October 31, 1952	Public
CSLC/Richfield/Socony	April 29, 1964	Public
CSLC/Atlantic Richfield	October 28, 1971	Public
CSLC/Exxon/Atlantic Richfield	October 13, 1973	Public
CSLC/Aminoil	February 11, 1983	Public
University/Phillips	October 24, 1985	Public
University/Phillips	October 24, 1985	Public
Various	June 27, 1990	Confidential
CSLC/Atlantic Richfield	January 24, 1992	Public
ARCO/Mobil	March 1, 1993	Confidential
Mobil E&P US	January 1997	Confidential
Mobil/Venoco	April 1, 1997	Public
Mobil/Venoco	April 1, 1997	Public
•	March 13, 1998	Public
Jacobs Engineering Group	July 20, 2000	Confidential
Venoco	•	Confidential
Venoco	•	Public
Baker & O'Brien	,	Public
Santa Barbara County		Confidential
•	,	Public
OEC		Public
Intertek	• •	Public
	•	Confidential
	,	Public
	, ,	Confidential
		Confidential
		Public
• •	•	Confidential
		Confidential
		Confidential
		Public
		Confidential
•		Confidential
•	various	Public
		Public
		Public
. ,		Public
·		Public
Oil & Gas Journal		Public
		rublic
	TS Bishop/Bankline Oil CSLC/Richfield/Socony CSLC/Atlantic Richfield CSLC/Exxon/Atlantic Richfield CSLC/Exxon/Atlantic Richfield CSLC/Aminoil University/Phillips University/Phillips Various CSLC/Atlantic Richfield ARCO/Mobil Mobil E&P US Mobil/Venoco Mobil/Venoco Jacobs Engineering Group Venoco Venoco Venoco Baker & O'Brien Santa Barbara County CSLC OEC Intertek Venoco OEC Interact Interact Interact TS Bishop/Bankline Oil Venoco Ven	TS Bishop/Bankline Oil CSLC/Richfield/Socony CSLC/Atlantic Richfield CSLC/Exxon/Atlantic Richfield CSLC/Aminoil University/Phillips University/Phillips University/Phillips October 24, 1985 October 24, 1985 University/Phillips October 24, 1985 University/Phillips October 24, 1985 University/Phillips October 24, 1985 October 24, 1985 University/Phillips October 24, 1985 University/Phillips October 24, 1985 October 24, 1

# **EXHIBIT B**



# **EXHIBIT C**



# **EXHIBIT D**



# **EXHIBIT E**

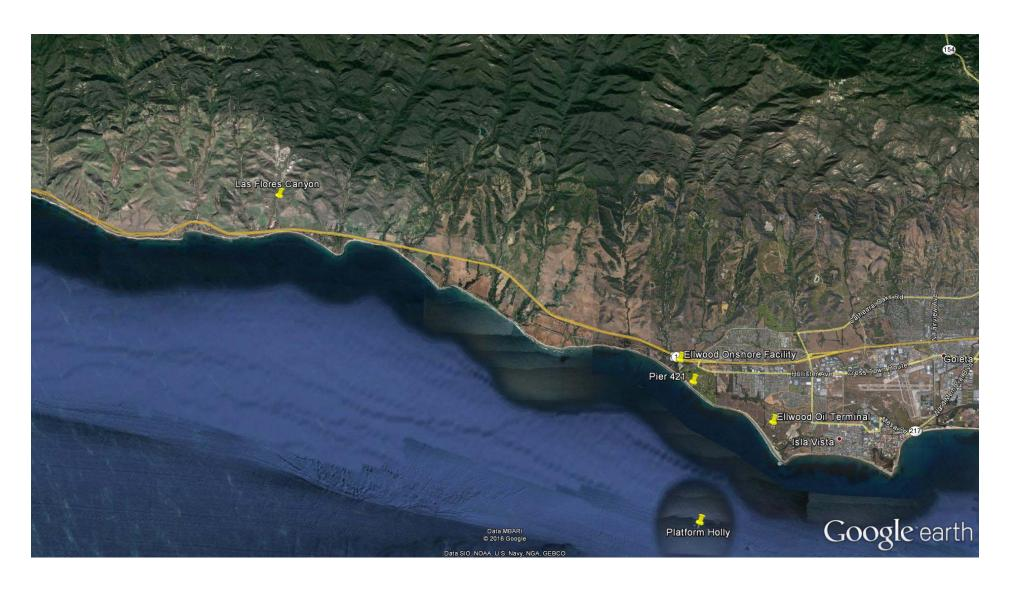


EXHIBIT F

Amortization Model Summary - Original Investment

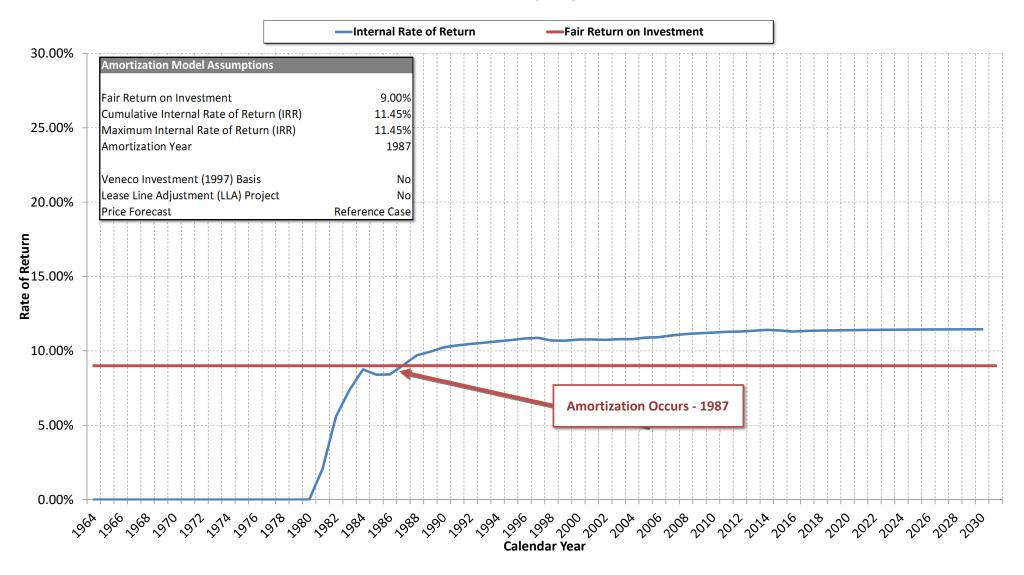


EXHIBIT G

Amortization Model Summary - Venoco Investment

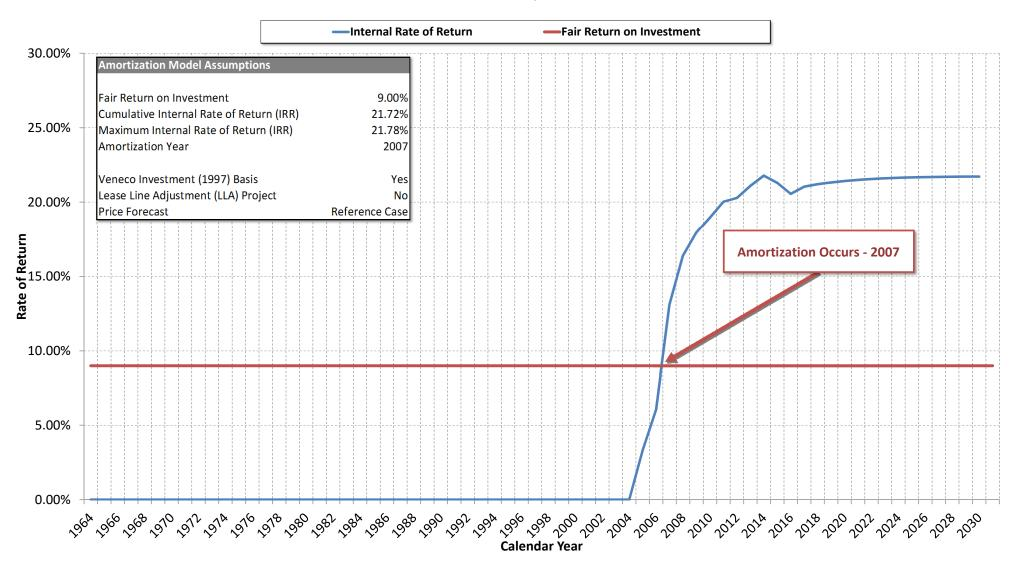


EXHIBIT H

Amortization Model Summary - Venoco Investment with LLA Project

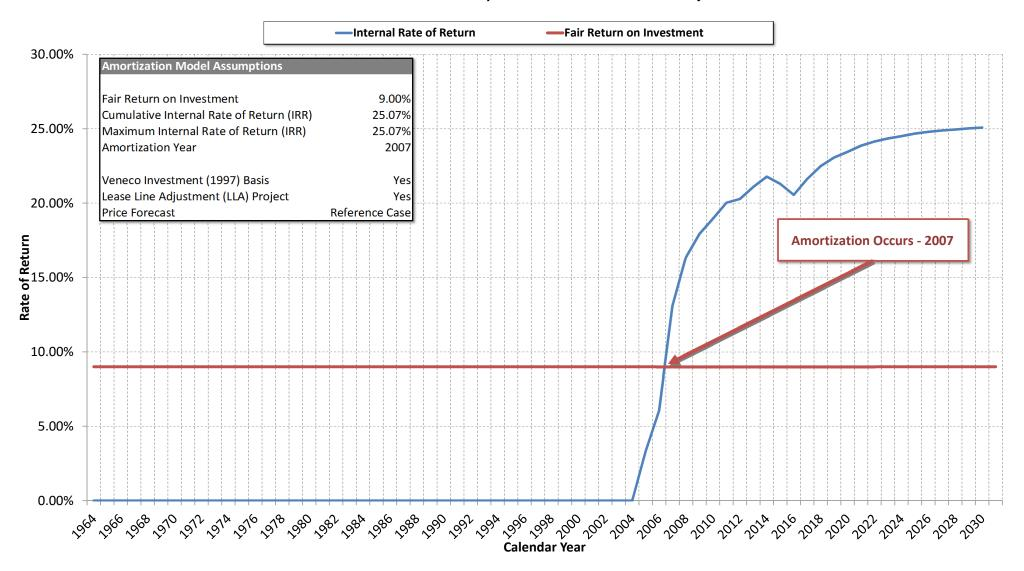


EXHIBIT I

Amortization Model Summary - Venoco Investment with EOF Relocated to LFC

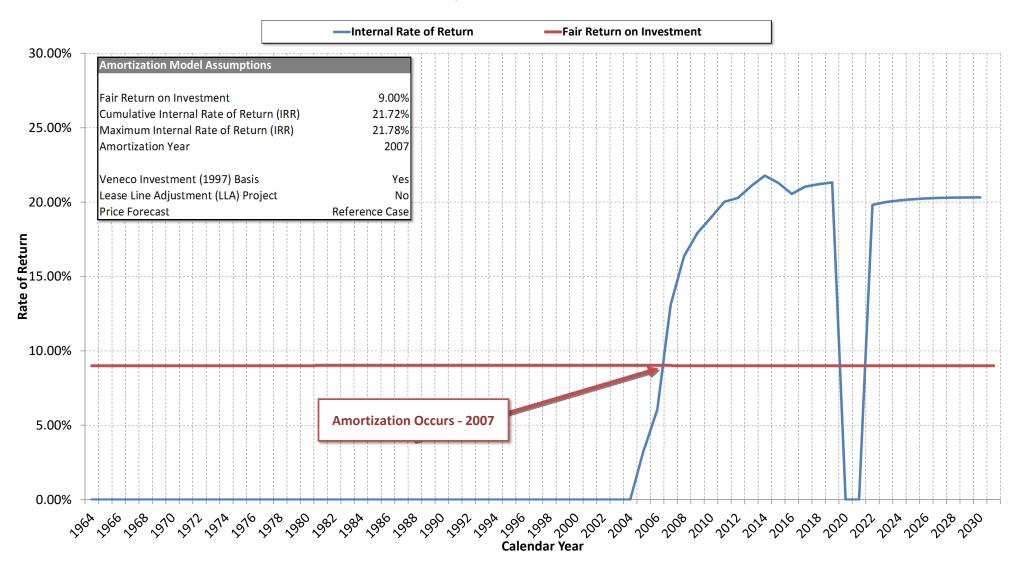


EXHIBIT J

Amortization Model Summary - Venoco Investment at a 5% Fair Return on Investment

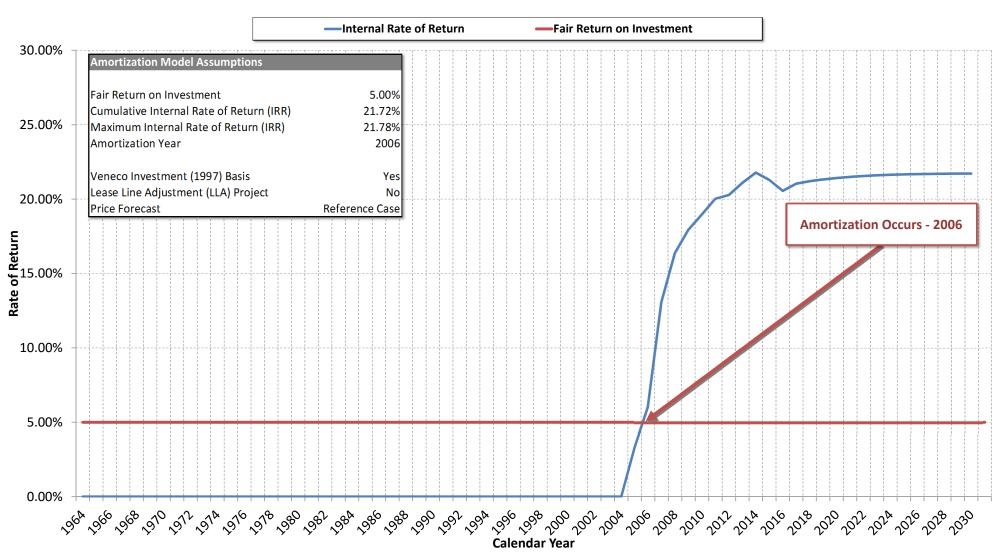


EXHIBIT K

Amortization Model Summary - Venoco Investment at a 14% Fair Return on Investment

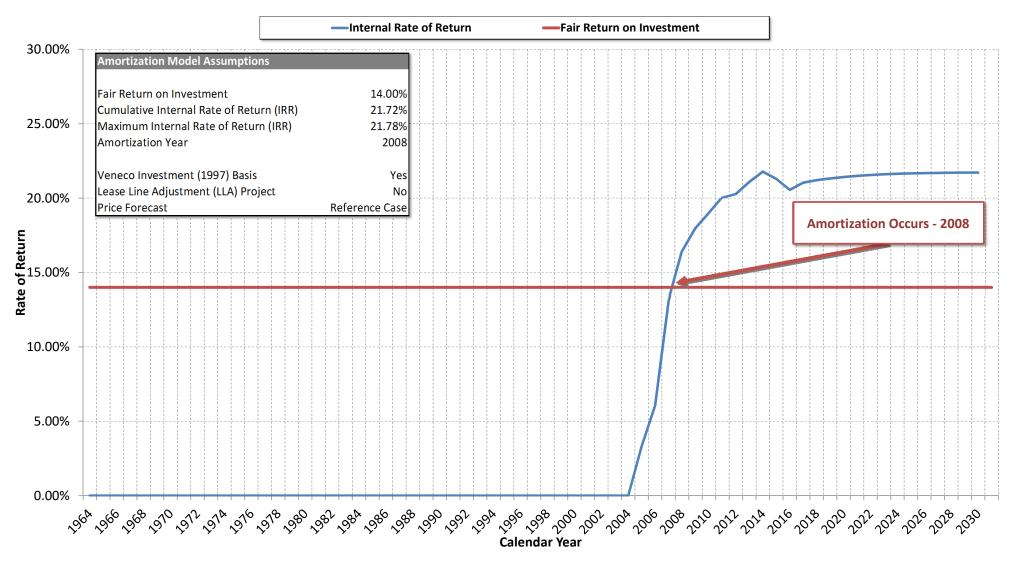


EXHIBIT L

Amortization Model Summary - Venoco Investment with the DOE/EIA High Price Forecast

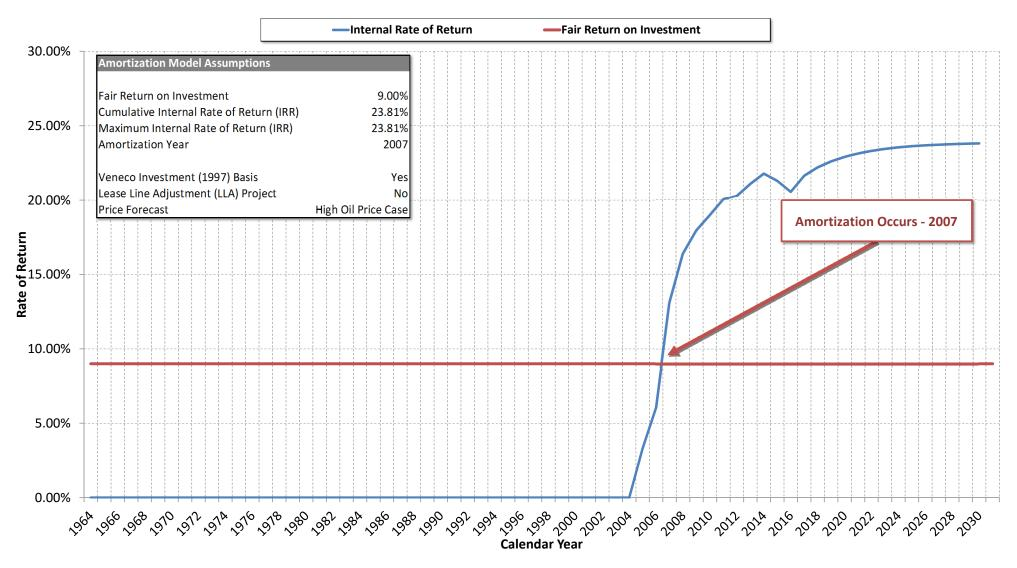


EXHIBIT M

Amortization Model Summary - Venoco Investment with the DOE/EIA Low Price Forecast

